MOMBASA COUNTY

KENYA

Mombasa County, is Kenya's eleventh-largest county by population. It is also the fourthhighest contributor to the country's GDP and is a major sea port.

Despite **paraffin** dominating cooking and lighting, the County Integrated Development Plan features a legal framework for solar and wind energy.

Mombasa has a high potential for solar and wind energy. Local industry is a major consumer of electricity. Given that a large share of the population depends on traditional fuels for cooking and lighting, renewable energy and electricity can help provide affordable, reliable, and clean alternatives.

Mombasa County is a **networking region** of the 100% Renewables Cities and Regions Roadmap project.

LAND

AREA

212.5 km²

Source: Kenya Ministry of Devolution; Kenya NBS

1008

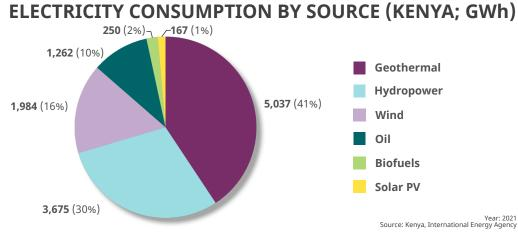
RENEWABLES CITIES & REGIONS ROADMAP


Local Governments for Sustainability Supported by


on the basis of a decision by the German Bundestas
 CONTRIBUTION TO KENYA'S GDP
 POPULATION

 4.9%
 1,208,333

 Year: 2023 Source: Kenya NBS
 Year: 2023







(ELECTRICITY) 90%

RENEWABLE SHARE

Source: Kenyan Ministry of Devolution; International Energy Agency

ELECTRICITY SHARE

IN COOKING

.7%